# Joint Melksham Neighbourhood Plan 2 (JMNP2)

# **Community Facilities DRAFT Evidence Base Report V6**

September 2023

Appendices

Appendix 1 Health Facilities

Appendix 2 List of Pubs in Melksham

### Joint Melksham Neighbourhood Plan2

### **Community Facilities Report**

## 1 Introduction & Policy Context

This report is an update of one produced as part of the evidence base to the first Joint Melksham Neighbourhood Plan (JMNP) which was 'made' (or adopted) in July 2021. The update of the Neighbourhood Plan (JMNP2) retains, updates and adds new policies in response to changed context since the first Plan was made.

The National Planning Policy Framework 2023 (NPPF)<sup>1</sup> defines community facilities as facilities such as local shops, meeting places, sports venues, open space, cultural buildings, public houses and places of worship. Policies should plan positively for the provision of these services, to help promote healthy and safe communities (para. 93).

The Wiltshire Core Strategy identifies community and health facilities in Melksham as under pressure, with most GP surgeries and primary and secondary schools at capacity (para 5.80). It includes the following key issues and considerations in relation to community facilities:

- 'Wherever possible, key community services and facilities should be located within or well related to the town centre to help promote and deliver the requisite regeneration. This should include consideration for how to best provide for the proposed new community campus for the town, which would offer a number of services and facilities, including leisure uses.'
- 'Developer contributions from future housing growth should help to deliver infrastructure necessary in the town. In particular, there is a need to increase the capacity of GP surgeries, particularly towards the west of the town. Additional cemetery capacity is also needed.' (para. 5.83). The expansion of Melksham cemetery is on Wiltshire Council's Regulation 123 List (meaning that it may be funded, in whole or in part, by Community Infrastructure Levy).

## 2 Community Facilities in Melksham Joint Neighbourhood Plan Area

#### Key Assets

There is a range of community facilities throughout the Melksham Neighbourhood Area, both within Melksham town and the settlements of Melksham Without. These facilities and services host and support a variety of community activity within the Neighbourhood Area.

The Neighbourhood Area is home to some highly valued community facilities, particularly its sports facilities (some of which are of regional importance) and Melksham Assembly Hall, (an important cultural facility for the local community). The Neighbourhood Plan Steering Group has also identified the high quality community centres and village halls within the area as a key positive asset.

Particularly within the rural settlements in Melksham Without, community activity is centred around key community hubs such as community centres or pubs; these are venues that are used for a range of different uses by a number of organisations. This is illustrated in Table 1 below.

Melksham Without Parish Council has put together comprehensive details on possible emergency rest centres in the parish. In some serious emergency situations such as flooding, fire or a bomb warning, the police may

1

https://assets.publishing.service.gov.uk/government/uploads/system/uploads/attachment\_data/file /1182995/NPPF\_Sept\_23.pdf

advise people to evacuate their homes. If this happens, the local council assisted by the voluntary organisations will set up a rest centre to look after evacuees who have nowhere else to stay.

Rest centres are usually set up in leisure centres, schools or church halls and provide a safe shelter for people until they are allowed to return to their homes or are provided with temporary accommodation.

#### Current gaps in provision of community facilities

The Neighbourhood Plan Steering Group has identified a lack of theatre and cinema space in the Neighbourhood Area.

Funding from new housing developments has been provided to build a new village hall on Semington Road, in Berryfield, and a new community centre is planned to be constructed for the residents in the newest part of Melksham, to the east.

The new Community Campus situated in the town is a hub for community services, and providing a new library, swimming pool, sports hall, gym, dance studio and meeting room, amongst other facilities. The Campus is a hub for the whole Melksham Community Area and likely beyond.

#### Future need for community facilities

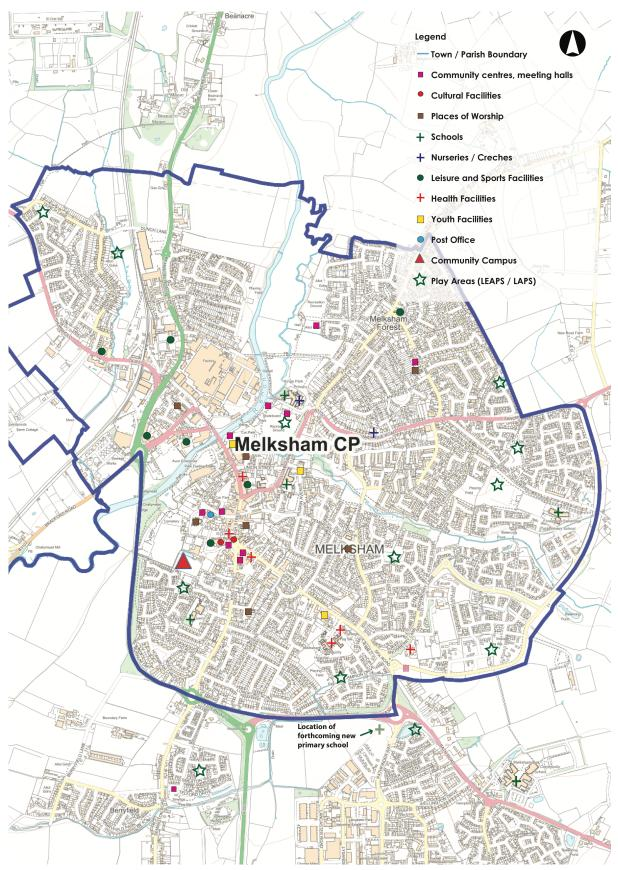
As development and potential strategic allocation sites come forward in the Neighbourhood Area, it will be important to ensure that new facilities are provided so that the day to day needs of the increasing population can be met. This is particularly important for the provision of health care facilities, such as GP and dental surgeries, and schools (existing primary schools in the Neighbourhood Area are already oversubscribed). See Appendix 1 for more detail on health care provision in the area.

The capacity at the area's only secondary school, Melksham Oak is shifting. It isforecast to rise slightly above the proposed capacity of 1500 between 2023 to 2026, by 2027/28 the school is expected to have 1500 pupils (figures from Melksham Oak Community School, 2019). An extension to the school has recently been built.

#### This Report

The facilities and information listed within this report have been collated and researched by the Neighbourhood Plan Steering Group with help from their planning consultants. Despite this, the list cannot be said to be exhaustive (there are almost certainly more facilities than those listed below).

The maps, lists and Table below identify the community facilities within the Neighbourhood Area.



#### Map 1 – Melksham Town Community Facilities (see also list below)

#### List of Melksham Town Community Facilities (see also Map 1)

# Community Campus

#### Community centres, meeting halls

- 1. Melksham Town Hall
- 2. Riverside Community Centre
- 3. St Michaels Church Room
- 4. Rachel Fowler Centre
- 5. Forest Community Centre
- 6. Adventure Centre
- 7. Campion Drive Pavilion
- 8. Masonic Lodge
- 9. Bangladeshi Centre

Cultural facilities

- 1. Melksham Assembly Hall
- 2. The Meeting Space

#### Places of worship

- 1. Queensway Chapel (inc. Community Centre / Hall and Nursery)
- 2. St. Michael's & All Angels' Church
- 3. Melksham United Church
- 4. Church of St Andrew
- 5. Ebenezer Baptist Church
- 6. Melksham Baptist Church
- 7. St Anthony of Padua

# Schools

- 1. The Manor CofE VC Primary School
- 2. River Mead School
- 3. Aloeric Primary School
- 4. Forest & Sandridge C of E Primary School
- 5. Melksham Oak School

# Nurseries, creches

- 1. River Mead Nursery (Little Fir Tree Nursey)
- 2. Little Robins

### Health facilities

- 1. Melksham Community Hospital
- 2. Spa Medical Centre
- 3. Market Place Dental
- 4. Giffords Surgery
- 5. Melksham Dental Practice
- 6. Regency Dental Practice

#### Leisure & sports facilities

- 1. Melksham School of Tap & Ballet
- 2. Spencer Sports and Social Club
- 3. Melksham House (closed)
- 4. Snap Fitness
- 5. Fierce Fitness

# **Youth facilities**

- 1. Scout Hut and Guide Centre
- 2. Canberra Children's and Young People's Hub (inc. meeting room and nursery, Young Melksham (inc. Teen Talk and No Limits, Walking Netball, in2sports)
- 3. Army Cadet Force

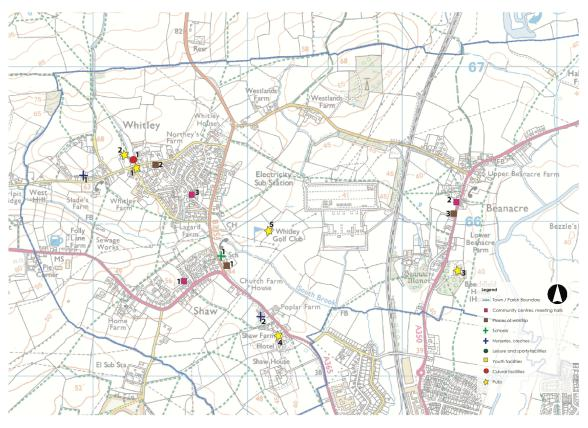


#### Post Office

Melksham Post Office

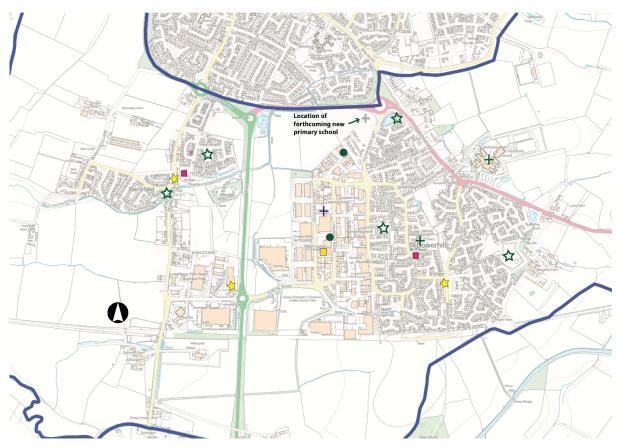
See Appendix 2 for a full list of pubs in Melksham

#### Melksham Without Community Facilities (see also list below)



Map 2 Whitley, Shaw and Beanacre Community Facilities

Map 3 Bowerhill and Berryfield Community Facilities



Joint Melksham Neighbourhood Plan, Community Facilities Report, September 2023 UPDATE

#### List of Melksham Without Community Facilities (see also Maps 2 & 3, and Table 1 below)

#### Community centres, meeting halls

- 1. The Beeches Village Hall
- 2. St Barnabas School Room
- 3. Whitley Reading Rooms
- 4. Berryfield Village Hall
- 5. Bowerhill Village Hall

#### Places of worship

- 1. Shaw Christ Church
- 2. Whitley Methodist Church
- 3. St Barnabas Church

# Schools

- 1. Shaw C of E Primary School
- 2. Bowerhill Primary School
- 3. Melksham Oak Community School

Cultural facilities

1. Phone box library



- 1. Spindles Bike Shop
- 2. The Pear Tree Inn
- 3. Beechfield House Hotel
- 4. Shaw Country Hotel (closed)
- 5. Golden Fleece
- 6. IL Vello D'Oro
- 7. The Milk Churn
- 8. The Pilot

Nurseries, creches

- 1. Daisy Chain Nursery
- 2. Rocking Horse Nursery
- 3. ABC

#### Leisure & sports facilities

- 1. Boomerang Play Centre
- 2. Crossfit Civitas gym
- 3. Wiltshire School of Gymnastics

#### Youth facilities

1. 2385 (Melksham) Squadron Air Training Corps

#### Melksham Without – Community Activity 'Hubs'

Table 1 below gives further information about the use and condition of key facilities within Melksham Without. Those listed could be considered 'hubs' of community activity, where a range of community activity takes place.

### Table 1 (below)

description	Owner of Condition facility /		Notes (inc. Organisations / events	Use / capacity		
	land		that use this facility)			
entres, meeting	halls	-	•			
Village Hall	MWPC	Good, block built	Pre-school held here. Changing rooms for associated recreation space, lunch club. There is a notice board a defibrillator.			
Church hall	Diocese of Salisbury	Fair	Notice board and defibrillator here. Table tennis. Kitchen.			
Village Hall	Parish Room and Reading Room at Whitley Registered Charity 305595	Good, brick built	Mobile library stops here. There is a notice board and defibrillator. Art group, yoga classes, toddler group, Tai Chi classes (Q'Gong)	Good use		
Brick built village hall. Main hall sits 212	Bowerhill Village Hall Trust Registered charity 297945	Good	Sometimes overflow classes from the primary school are held here. Scouts / Cubs / Beavers, Busy Bees, church groups, Slimming World, PHAB, SOLS for Health Alzeimers. Core Church also meet regularly here.			
brick built (built in 2023).	Berryfield Village Hall	Good	Various groups meet here, such as fitness groups and art groups. There is a notice board and a defibrillator.			
rship			·			
Church with meeting room	Church	Good	Monthly bookswap, garden club, café, craft, table games	Good use		
School	Local Education Authority / Academy	Good	Community hall here, Beavers and Cubs.	Oversubscribed		
School	Local Education Authority / Academy		Community hall, Bowerhill Pre-School	Oversubscribed. Sometimes overflow classes are held in Bowerhill Village Hall		
School and community facility	Local Education Authority / Academy	Good	Indoor and outdoor school facilities. Aero Badminton Club held every Wednesday. Lancaster House is an exclusion zone annex of this school.			
	Village Hall   Church hall   Church Hall   Village Hall   Brick built   village hall.   Main hall sits   212   brick built   (built in 2023).   rship   Church with   meeting room   School   School and   School and	Partnes, meeting hallsVillage HallMWPCVillage HallDiocese of SalisburyChurch hallDiocese of SalisburyVillage HallParish Room and Reading Room at Whitley Registered Charity 305595Brick built village hall. Main hall sits 212Bowerhill Village Hall Trust Registered charity 297945brick built (built in 2023).Berryfield Village Hallbrick built (built in 2023).Berryfield Village Hallchurch with meeting roomChurchSchoolLocal Education Authority / AcademySchool and community facilityLocal Education Authority / Authority / Academy	entres, meeting hallsVillage HallMWPCGood, block builtChurch hallDiocese of SalisburyFairVillage HallParish Room and Reading Room at Whitley Registered Charity 305595Good, brick builtBrick builtBowerhill Village HallGoodVillage hall.Bowerhill Village HallGoodVillage hall.Bowerhill Village HallGoodMain hall sitsTrustRegistered charity 297945brick builtBerryfieldGoodvillage normalVillage HallMain hall sitsChurch212Berryfieldbrick builtBerryfield(built in 2023).ChurchSchoolLocalEducation Authority / AcademyGoodSchoolLocalEducation Authority / AcademyGoodSchool and communityLocalEducation Authority / AcademyGood	Preschool held here.   Village Hall MWPC Good, block built Pre-school held here. Changing rooms for associated recreation space, lunch club. There is a notice board and defibrillator.   Church hall Diocese of Salisbury Fair Notice board and defibrillator.   Village Hall Parish Room and Reading Room at Whitley Good, brick built Mobile library stops here. There is a notice board and defibrillator. Art group, yoga classes, toddler group, Tai Chi classes (Q'Gong)   Brick built Bowerhill Good Sometimes overflow classes from the primary school are held here. Scouts / Cubs / Beavers, Busy Bees, church groups, Slimming World, PHAB, SOLS for Health Alzeimers. Core Church also meet regularly here.   brick built (built in 2023). Berryfield Good Various groups meet here, such as fitness groups and art groups. There is a notice board and a defibrillator.   school Local Good Monthly bookswap, garden club, café, craft, table games   School Local Good Community hall here, Beavers and Cubs.   School and community Local Good Community hall, Bowerhill Pre-School   School and community Local Good Community hall, Bowerhill Pre-School   School and community Local Good Local   Bord Good		

2 Pear Tree Inn	Pub	Private owner	Good	Holds regular community activities such as craft days, comedy nights and charity events.					
8 The Pilot	Pub with community facility	Private Owner	Good	Notice board and defibrillator here. Bingo / quiz night. Pilates, choir, keep fit classes					
Leisure and Sports Facilities									
1 Boomerang Play Centre	Indoor play centre with soft play, indoor pool, trampoline park, cafe	Boomerang		Little Joey's Nursery is on site					

#### **Appendix 1: Health Facilities**

Access to local health facilities and services is a very high priority for local residents. The population's recent and expected future growth, caused by significant development in the Neighbourhood Area, is one of the main reasons for this.

The Wiltshire Health and Wellbeing Joint Strategic Needs Assessment Report 2017/18, which outlines current and projected need for health and wellbeing infrastructure in Wiltshire, used a projected population increase for the whole of Wiltshire which was surpassed by the actual population increase that occurred. This again highlights the importance of access to health facilities for the Melksham community.

Research carried out between 2015-2018 by the Neighbourhood Plan Health and Community Sub-Group indicated a shortfall in GP surgery staff.

Existing health facilities in Melksham Neighbourhood Area:

- Melksham Community Hospital
- Spa Medical Centre
- Market Place Dental
- Giffords Surgery
- Regency Dental Practice
- Wiltshire Air Ambulance (Bowerhill)

There is also a range of health and social care sessions and groups that run from various community facilities listed in this report, such as mental health support groups and

The Strategic Outline Case for Chippenham, Melksham and Trowbridge (NHS Clinical Wiltshire Commissioning Group, 2017) selects the preferred way forward for the re-provision of community and primary care services in the area. It sets the context and gives detail on existing facilities in the area. The following information is taken from this report.

There are 11 GP practices which support the local population of Chippenham, Melksham and Trowbridge.

#### **Melksham Community Hospital**

Melksham Community Hospital sits on a site of 3.53 hectares. It provides outpatient services including some specialised Wiltshire-wide services. The following services were delivered from Melksham in 2020:

- Children and Adolescent Mental Health (Oxford Health)
- Diabetes (Wiltshire Health and Care)
- Dietetics (Wiltshire Health and Care)
- Neurology specialists (Wiltshire Health and Care)
- Orthotics (Great Western Hospital)
- Pulmonary rehabilitation (Wiltshire Health and Care)
- Podiatry (Wiltshire Health and Care)
- Adult speech and Language therapy (Wiltshire Health and Care)
- Paediatric speech and Language therapy (Virgin Health)
- Tissue Viability (Wiltshire Health and Care)
- Wiltshire Orthopaedic Network (Wiltshire Health and Care)
- X-ray (Royal United Hospital)
- Wiltshire Wheelchair Service (Wiltshire Health and Care).

x 1B Primary Care Activity Modelling m, Trowbridge and Chippenham Primary Care I
Appendix 1 Melksham,

Difference between current current infrastructur e and NHSE S106 GIA		94	-418	-554	-370	-1248	-232	-400	-140	-772	-109	-642	-454	-587	-1792
Difference between between NHSE PID Estimator and NHSE 3106 calculation of GIA		-300	-258	-379	-253	-1190	-298	-339	-168	-805	-253	-300	-340	-297	-1190
Capita estimates of GIA Requirement s 2026 inc housing MHSE 5106 Calculator)		1292	1333	875	584	4084	1125	1000	333	2458	584	1292	1167	958	4001
ructure	Difference (current minus projected) in GIA m 2	394	-160	-175	-117	-58	66	-61	28	33	-144	342	114	290	-602
Comparison with current infrastructure	Current treatment rooms	6	11	2	3	25	13		4	17	22		13		35
arison with	Curren t C&E rooms	10	13	7	e	33	∞		2	10	4		10		14
Com	Curren t GIA	1386	915	321	214	2836	893	600	193	1686	475	650	713	371	2209
mator)	GIA m2	992	1075	496	331	2894	827	661	165	1653	331	992	827	661	2811
Infrastructure Requirements 2026 inc housing (based on NHSE PID Estimator)	NIA Z	640	693	320	213	1866	533	427	107	1067	213	640	533	427	1813
	Public Space m2	448	485	224	149	1306	373	299	75	747	149	448	373	299	1269
	Clinical Space m2	192	208	96	64	560	160	128	32	320	64	192	160	128	544
	Treatment Rooms	Ŋ	ŝ	e	1	14	4	£	1	60	2	IJ	4	3	14
Infrastructure Req	c/E Rooms	7	7	4	2	20	9	5	1	12	2	7	9	4	19
	Projected population 2026 (inc housing)	20,973	21,287	10,993	6,012	59,265	16,360	13,453	3,935	33,748	6,480	20,976	17,258	13,007	57,720
	List size 2016	15582	15815	8167	4467	44031	13647	11222	3282	28151	5358	17345	14270	10755	47728
	Practice	Hathaway Medical Practice	Rowden Surgery	The Lodge Surgery	Jubilee Field Surgery	ΤΟΤΑΙ	Giffords Primary Care Centre	Spa Medical Centre	St Damian's Surgery (Bradford- on-Avon and Melksham Health Partnership)	TOTAL	Widbrook Medical Practice	The Lovemead Group Practice	Adcroft Surgery	Bradford Road Surgery	TOTAL
Chippenham					Trowbridge Melksham										

#### Appendix 2

#### List of Pubs in Melksham

Spencer's Social Club Pig & Whistle Forrester Arms The Watermeadow West End Kings Arms The Market Tavern Parsons Nose Hiding Place The Grapes (closed in September 2023) The Bear Buds Casa Henry's Alba Anticos The Meeting Space Liberal Club **Conservative Club**